## (Saliency Guided Faster R-CNN for object detection and **Recognition**)

Major Project report submitted in partial fulfillment of the requirement for the degree of Bachelor of Technology

in

## **Computer Science and Engineering/Information Technology**

By

Gulshan Kumar (191341)

Under the supervision

of Dr. Vipul Sharma



Department of Computer Science & Engineering and Information Technology

## Jaypee University of Information Technology Waknaghat, Solan-173234, Himachal Pradesh

#### Certificate

#### Candidate's Declaration

I hereby declare that the work presented in this report entitled "Saliency guided faster R-CNN for object detection and recognition" in partial fulfilment of the requirements for the award of the degree of Bachelor of Technology in Computer Science and Engineering/Information Technology submitted in the department of Computer Science &

Engineering and Information Technology, Jaypee University of Information Technology Waknaghat under the supervision of **Dr.Vipul Sharma** (Associate Professor(SG)

Department of Computer Science and Engineering.

I also authenticate that I have carried out the above mentioned project work under the proficiency stream in Machine Learning.

The matter embodied in the report has not been submitted for the award of any other degree or diploma.

GULSHAN KUMAR (191341)

This is to certify that the above statement made by the candidate is true to the best of my knowledge.

(Supervisor Signature) Dr.VIpul Sharma

Assistant Professor Computer Science and Engineering

# **CONTENT**

Title	Page No.
Chapter 1 (Introduction)	8 - 14
Chapter 2 (Literature survey)	15 - 19
<b>Chapter 3 (System Development)</b>	20 - 37
<b>Chapter 4 (Performance Analysis)</b>	38 - 44
Chapter 5 (Conclusion)	45 - 47
References	48 - 50

# **List of Abbreviations**

RNN	Recurrent Neural Network	
СР	Conditional Probability	
YOLO	You Only Look Once	
CNN	Convolutional Neural Network	
NN	Neural Network	
R-CNN	Region Based Convolutional Neural Network	
F-CNN	Fast Region Based Convolutional Neural	
ML	Machine Learning	
DL	Deep Learning	
IDD	ImageNet Dataset	
IMG	ImageNet	
GST	Green Signal Timer	
TTL	Time To Live	

### **ACKNOWLEDGEMENT**

First and foremost, I want to give God the highest praise for His heavenly grace, which enabled us to successfully finish the project work. My supervisor, **Dr. Vipul Sharma**, **Assistant Professor**, **Department of CSE Jaypee University of Information Technology**, Waknaghat, has my deepest gratitude and gratitude. My supervisor has a wealth of knowledge and a genuine interest in the "Research Area" needed to complete this assignment. This project was made possible by her never-ending patience, academic leadership, constant encouragement, frequent and vigorous supervision, constructive criticism, insightful counsel, reviewing several subpar versions and revising them at all levels. It is my regarded joy to introduce this project and earnestly thank each and every individual who helped me in this project.

I express my earnest gratitude to **Jaypee University of Information Technology** for giving an open door and such a decent learning climate. I express my sincere gratitude to Jaypee University of Information Technology, Solan for offering help for everything and for giving productive analysis and support which prepared us to the fruitful culmination of the project. I want to offer my genuine thanks to everyone involved for giving me all important help and support and motivation to embrace this study and make it conceivable.

I'm incredibly grateful to **Dr. Vipul Sharma**, (supervisor for the project and Assistant professor for his important direction and backing. I'm likewise thankful to the subjects of this review for their collaboration and interest. Last however not the least I thank god and my parents for every one of the endowments. I would also want to express my gratitude to everyone who has directly or indirectly assisted me in making this project a success. In this unusual scenario, I would like to thank the numerous staff and coordinators, both teaching and non-teaching, who have created their convenient assistance and helped my project.

**GULSHAN KUMAR** 

(191341)

#### **Abstract**

The major purpose of our project to dectect object using faster R-CNN to develop a technique for programmed object finding and counting on throughways. Our method does not rely on foundation; rather, it employs a channel through which we identify and count the cars, record a video or a photograph, and then make a decision to give the total number of object.

The purpose of this approach is to create a superior object detector structure inside the project for smoother detection of object flow and to increase a overall efficiency.

The major goal is to expand the continuing object of the executive frameworks. Various methods, such as cost-based control frameworks and expanding current foundations are available, however they are difficult to carry out and wasteful. As a result, it is more compelling to develop a detection structure capable of dealing with varying different type of object.

As a result, detection time durations may be altered. The rationale behind this framework aims to create a detection board architecture that is adaptable to changing object. The business venture comprises three fundamental components, namely Object discovery, including the number of Object on various paths, with the sign time varying according to object density. The adaptable The executive framework for detection reduces deferrals and stoppages at junctions. by employing continuous data One of the most important things to do is upgrade object detection. Most clever methods for reducing trip time and increasing driving rates in Framework for metropolitan object This will decrease when the typical holding time decreases. Aid in reducing emissions at crossings, hence lowering the contamination in general Congestion is a growing problem on numerous object. There are regions everywhere. Nearby specialists should always try to increase the efficiency of their object organizations and to limit any disruptions.

The real-time detection density estimation method in your suggested system uses image processing and object detection to take a picture from the cameras at object intersections as info. Three modules—the saliency Detection, object detection, and Simulation modules—can be separated out to form this system. As can be seen in the figure below, this image is given to the vehicle detection algorithm, which takes advantage of YOLO. To determine the traffic density, the number of vehicles in each category—such as cars, bicycles, buses, and trucks—is detected. This density, along with a few other variables, is used by the signal switching algorithm to determine how long each lane will wait for the object. A timely update is made to the boundary around object.

In order to prevent a particular object from going without detection, the detection time is limited to a maximum and minimum value. Additionally, a simulation is created to show the system's effectiveness and contrast it with the current static system.

## **Chapter-1**

## **Introduction**

#### 1.1Introduction

This project is aiming at solving object detection problems on images with large varieties in fields of size, angle, posture. Instead of using inefficient and traditional region based convolutional neural networks(R-CNN), with producing candidate bounding boxes with CPU and passing CNN one by one ,we choose Faster R-CNN , a method approaching real time rates, ignoring the time spent on region proposals and thus realizing the speed improvement .I have test this method on ImageNet dataset . In this project mainly working on faster R-CNN for object detection and recognition and object detection is a challenge in computer vision.

The object detection faster R-CNN system was one of the most exciting implementations of embedded systems, and it is still in use today. This is a faster R-CNN system that uses embedded technologies and is somewhat sophisticated in nature because we must analyse Object in four separate directions while delivering adequate timing to each of the object .Nowadays, with the advancement of technology, it is feasible to find solutions to the majority of human issues, including object congestion. Over the years, there has been a sharp increase in object detection, which has had detrimental effects on the community, including delays that could have been avoided, road rage, accidents, air pollution, and fuel waste. One of the numerous causes of object congestion is poor detection management systems.

The first object detection was created in London to manage object brought on by nearby horse carriages.

Region proposal methods typically rely on inexpensive features and economical inference schemes. Selective Search, one of the most popular methods, greedily merges super pixels based on engineered low-level features. Yet when compared to efficient detection networks, Selective Search is an order of magnitude slower, at seconds per image in a CPU implementation. Edge Boxes currently provides the best tradeoff between proposal quality and speed, at 0.2 seconds per image.

govern the expressway framework in boundary region. The object Executives Framework intends to provide with a faster and more secure method.

on boundray area turnpikes by increasing the utilisation of available expressway limit, efficiently controlling incidents and unusual events, providing voyager data, and providing impetus to sharing Since the first massive human settlements, numerous image and transportation have coexisted. The same forces that encourage people to congregate in large urban areas also cause some of the worst object congestion on city roadways. Urban communities are important economic growth forces in every country. The transportation framework provides the finest approach to advancements as well as a object for reaching objections. A poor transportation infrastructure stifles economic activity and creates barriers to growth.

With today's growing purchasing power, the number of numerous object on the platfrom creates heavy object that is difficult to regulate.

This problem is even more serious, especially in large amount of image. When compared to the progress of foundational elements such as roadways, crossing locations, and expansions, object development here is nonlinear. It is frequently difficult, and in some cases impossible, to modify or widen them in existing metropolitan neighbor hoods .New construction requires as much time as is required to meet all requirements. To improve crossing point, the options available with boundary division are to force one way or use conventional object watching and controlling, as well as a previously specified flagging structureThe conventional framework is powerful, yet it is limited when humans can operate. Human 7 mediation is available to take cunning, basic decisions, and resolve situations. Object cops determine the period for object detection control based on the thickness of various pathways. The existing programmed architecture controls object detection at convergence using preset sign timings. It's time to be The again concludes the preset time based on his/her analysis of object conditions for a given convergence. In most cases, these strategies are insufficient, due to unforeseen variations in object progression apart from peak hours. In the event of stalling, the cyclic flagging approach with existing fixed time in the robotized framework will be employed, regardless of whether there are few or no cars available on the other street. Fixed time won't be unsightly if a large number of vehicles are waiting to cross the crossing. People will waste time, miss out on opportunities, and get confused as a result of unnecessary pauses .Gridlock has a significant impact on the development and movement of goods by businesses. In comparison to what the official performs in the usual framework, there is a need for planned alteration of sign timing with changing object circumstances. Framework should be capable of dealing with emergencies.

Object recognition is a computer vision breakthrough that finds and selects objects in image or video layouts. People recognise several objects in photos with little effort, despite the fact that the image of goods may vary significantly in various perspectives, sizes and scales, or, in any case, when they are decoded or rotated. Items can be perceived in any event when they are obstructed to some degree by the viewpoint.

In today's world, we must deal with a variety of difficulties, one of which is numerous object, which is becoming increasingly hard to detect.

As object detection increased, several concerns occurred, such as image crashes, bottlenecks, and so on. detection was a particularly difficult problem .As a result, many examiners stand out enough to be observed by ITS, for example, predicting detection flow in view of object checks at R-CNN identify bottlenecks. This task will continue to be a test for PC vision frameworks. Several approaches to dealing with this project have been tried over the course of several years.

There are several approaches for identifying object detection, such as movement identification, introducing lasers on both sides of the image, and so on, which is lengthy and contains numerous fittings. This system employs image processing algorithms to count the number of cars on the road and evaluate the thickness. The number of object discovered can be used to monitor or manage the object detection.

This is possibly the greatest modern method that nations are attempting to include into the object architecture. It intelligently organises object, allowing you to sort out R-CNN without requiring the assistance of a person.

In previous papers, the great majority of them used a matching method, taking the primary edge and then making deductions and approaches .

The primary goal of differentiating object and incorporating them in a video or image document is to create a system for programmed vehicle finding and counting on highways. Our method does not rely on foundation; rather, it employs a channel via which we detect and count the image, record a video or a photograph, and then make a decision to give the total number of object.

This again concludes the preset time based on his/her analysis of vast conditions for a given convergence. In most cases, these strategies are insufficient, due to unforeseen variations in traffic progression apart from peak hours. In the event of stalling, the cyclic flagging approach with existing fixed time in the robotized framework will be employed, regardless of whether there are few or no cars available on the other street. Fixed time won't be unsightly if a large number of object .People will waste time, miss out on opportunities, and get confused as a result of unnecessary pauses. gatering has a significant impact on the development and movement of goods by businesses. In comparison to what the official performs in the usual framework, there is a need for planned alteration of sign timing with changing traffic circumstances. Framework should be capable of dealing with emergencies. Object recognition is a computer vision breakthrough that finds and selects objects in image or video layouts. People recognise several objects in photos with little effort, despite the fact that the image of goods may vary significantly in various perspectives, sizes and scales, or,

in any case, when they are decoded or rotated. Items can be perceived in any event when they are obstructed to some degree by the viewpoint.

The conventional framework is powerful, yet it is limited when humans can operate. Human 7 mediation is available to take cunning, basic decisions, and resolve situations. detection cops determine the period for object control based on the thickness of various boundray. The existing programmed architecture controls detection at convergence using preset detection. It's time to be The again concludes the preset time based on his/her analysis of image conditions for a given convergence.

#### **Problem Statement**

One drawback of Faster R-CNN is that the RPN is trained where all anchors in the minibatch, of size 256, are extracted from a single image. Because all samples from a single image may be correlated (i.e. their features are similar), the network may take a lot of time until reaching convergence

There are several causes of clog; the majority of them reduce the limit of the detection at a certain location or over a specified length, such as persons leaving on the streets or an increase in the number of object. When the street object thickness is low, the detection signal displays a comparable uasal time, causing other path detection to increase and generate traffic jams.

Due to this difficulty, emergency object, and firefighting image frequently fail to arrive on time. The fact that prompted us to direct this investigation is that signal assignment is still based on time in many cities throughout the world. The clock strategy has a problem in that when there is less traffic on a street, a green sign is still distributed to the street until its clock esteem falls to 0, while traffic on another street, which is more, meets a red sign about then, causing obstruction and time hardship commutators. A huge chunk of today's frameworks are not robotized and are prone to human error. The primary goal of this article is to create a superior roadway network structure within the city for smoother traffic flow and to improve a city's overall efficiency

Blockage is a difficult issue to handle in metropolitan settings, because the number of object consistently increases faster than the available detection foundation to support them, and it becomes much more horrible in the case of fender benders. This issue has an impact on many aspects of modern life, including financial outcomes, car crashes, an increase in nursery outflows, time wasted, and health hazards. In this unusual situation, modern civilizations may rely on the detection board architecture to reduce congestion and its negative

implications. detect the board frameworks are made up of a variety of usage and executive instruments to improve overall detection proficiency and transportation framework security. Furthermore, to address this issue, the object executives framework collects data from many sources, uses such data to identify threats that may degrade traffic competence, and then provides various sorts of support to regulate them. In response to this query, this essay proposes an order, survey, obstacles, and future perspectives for implementing a traffic board architecture. In this paper, we provide a technique for an intelligent traffic framework that makes use of existing infrastructure such as CCTV, ATC, and so on. The main purpose of this effort is to gradually time the traffic signal using CCTV based on traffic thickness. Using this powerful timing, we propose to nurture a component for correspondence between traffic signals for arrival of traffic reliant on load limit, allowing us to keep a strategic distance from jams well ahead of time. In the case of a jam, the planned mechanism will be used to clear traffic. Additionally, any difficulties between the Web of Things and the Traffic the board structure must be resolved. The crisis vehicle acquisition framework has been considered.

## Methodology

There are several methods for recognising object from a huge dateset, such as movement identification. putting lasers on both sides of the algo, and so on, which is lengthy and contains a massive amount of equipment To count, this technique employs image processing algorithms. the thickness and quantity of object on the dataset. The number of object discovered can be used to keep an eye on or adjust the detection signal Our plan is based on two factors. sections, video-based object recognition and image-based object location processing.

With the unusually high levels of congestion from one side of the globe to the other, and it's Traditional methods of administration are ineffective for seamless compensation. Therefore, it is necessary to come up with a solution that can be adopted internationally and would result in. In order to improve traffic management The sign switches in the current conventional technique at its established typical stretch, however the thickness of the street cars at each sign does not .As a result, the static technique fizzles out. In such a case, in the event that The sign continues to switch in its usual location, the side of the boundary that is most populated.

populated will always be completely filled. As mentioned in the preceding frameworks, they are still in use today, are only concerned with obtaining a vehicle count in order to conduct a relative review and assessment of detection. This should be feasible. There are several initiatives forming to alter the current image layout of There are various campaigns under way to transition metropolitan populations totally under the 'framework.'Clever object Framework is one of these. Many efforts were made to develop a framework that may perform continuous traffic light observation, i.e., the boundary swapping time will not be affected rather than the sharing of time will Count the number of object on each row. This method of determining the number of object is used and so on may be performed by employing various locations procedures. Procedures such as object

identification using sensors may fail under certain situations. At peak times, image becomes more congested. Our goal is to develop and cultivate a small to depict the continuous street situation in addition to monitoring and resolving detection concerns. As a result, to proceed, In this project, we are using a pre-prepared Consequences be damned AI Model to Carry out the article discovery task. Regardless of the consequences (You Only Look Once), is an arrangement for locating objects. It's one of the most outstanding pretrained models in terms of accuracy. What are the consequences? damned is a mash-up of RCNN (District-based Convolutional Brain Organizations) and LSTM (Localised Support Vector Machines) both make Consequences be darn much faster, competent, and efficient, powerful computation .Using the object location calculation in Simply said, one can determine not only not just what is seen in a snapshot but also the area in which an object is shown. Additionally, because the model was developed using a sizable dataset, it is capable of detecting picture sets in any irregular configuration, such as the ability to recognise objects that have been rotated 360 degrees. Consequences locate two objects that are safely in place. The band Be Damned is a good example. Contrary to conventional methods, which include applying a classifier to each image and making predictions, our approach only entails taking a single, thoughtful glance at the image. It creates a MxM framework and splits the picture into N pieces.

Consequences be damned now applies its calculation separately in allotments and foresee certainty score/Certainty score is the score that tells us whether or not an article is available. Just go for it and distinguish an article based on the certainty score.

When compared to other pretrained models, YOLO can handle more cases in less time. Regardless of the consequences, it registers its expectations in terms of precision and efficiency. There are numerous strategies for detecting object on street like movement identification, introducing lasers on the two roadsides, and so on, which is drawn-out and includes an enormous amount of equipment. This strategy utilises picture handling procedures to count the quantity of images s on the street and gauge the thickness. The quantity of image found can be utilised for looking over or controlling the detection. Our strategy depends on two sections, object recognition utilising video and object location utilising image processing.

object Detection Module – To detect object, the suggested system employs YOLO (You Only Look Once), It provides the precision and processing speed needed. A customised YOLO model, which can recognise a range of images including cars, phone, heavy object, was used to train the recognition system.

The dataset used to train the model was created by manually labelling photos that were scraped from Google using the graphical image annotation tool LabelIMG. Then, The model was prepared utilising pre-prepared loads acquired from the Just go for it site. The setting of the cfg record utilised for preparing was changed as per the determinations of our model. The quantity of result neurons in the last layer was acclimated to match the quantity of classes the model is intended to recognize by evolving the 'classes' variable. Our framework had four of these: a classroom, a bicycle, a table or bee, and a cart. In our model, 45 channels are delivered by changing the equation 5\*(5+number of classes)

The model was trained until the loss was much lower and no longer appeared to be decreasing after making these configuration adjustments. The workout was over at this point, and the weights had been adjusted to meet our needs. The OpenCV library was then used to detect object using these weights that were entered into the program.

You Only Look Once, Version 3 (YOLOv3), a real-time object recognition system, can identify specific objects in moving pictures, live feeds, or still images. The YOLO machine learning system makes use of characteristics that a deep convolutional neural network has learnt to locate an object. The third iteration of the YOLO machine learning algorithm is a more accurate rendition of the first ML approach. Ali Farhadi and Joseph Redmon created YOLO versions 1-3.

YOLO's first version was released in 2016, while the most recent, version 3, which is the one this article focuses on extensively, was released in 2018. YOLOv3 is an improved variant of YOLO and YOLOv2. YOLO is implemented using the Keras or OpenCV deep learning packages.

#### How does YOLOv3 function?

A Convolutional Neural Network (CNN) called YOLO is capable of swiftly recognising things. Incoming photos may be analysed as organised data arrays by CNNs, which can identify patterns in the data (view image below). YOLO has the advantage of being quicker than other networks while keeping accuracy. The model's predictions are impacted by the whole context of the picture since it enables the model to observe the full image during testing. Methods for convolutional neural networks, such as YOLO, "rank" areas based on how much they match predefined classes. High-scoring areas are reported as positive detections of the class to which they are to be supposed.

#### How to use YOLOv3?

The use of YOLOv3 is The initial step in implementing YOLOv3 would be selecting a suitable object detection project.. For beginners to get started with YOLOv3, it is best to choose a simple project with an easy premise, like identifying a certain animal or automobile in a movie. YOLOv3 does real-time detections. We will go over the necessary procedures and information in this section so that you may successfully use the YOLO machine learning method. Model Weights The website of YOLOv3's original developer, https://pjreddie.com/darknet/yolo, hosts weights and cfg (or configuration) files for download. Place the model weights in the "yolov3.weights" file in your current location after downloading them.

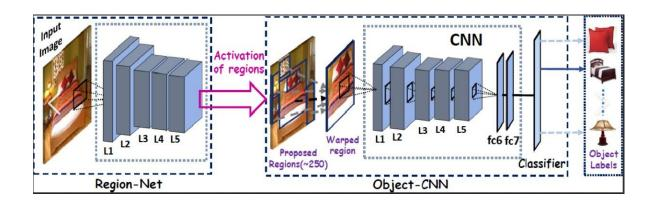
	_			-
	Туре	Filters	Size	Output
	Convolutional	32	$3 \times 3$	$256 \times 256$
	Convolutional	64	$3 \times 3/2$	128 × 128
	Convolutional	32	1 x 1	
1×	Convolutional	64	$3 \times 3$	
Į	Residual			128 × 128
	Convolutional	128	$3 \times 3/2$	$64 \times 64$
ſ	Convolutional	64	1 × 1	
2×	Convolutional	128	$3 \times 3$	
	Residual			64 × 64
	Convolutional	256	$3 \times 3/2$	32 × 32
ſ	Convolutional	128	1 x 1	
8×	Convolutional	256	$3 \times 3$	
	Residual			32 × 32
	Convolutional	512	$3 \times 3 / 2$	16 × 16
ſ	Convolutional	256	1 × 1	
8×	Convolutional	512	$3 \times 3$	
	Residual			16 × 16
,	Convolutional	1024	3 × 3 / 2	8 × 8
	Convolutional	512	1 × 1	
4×	Convolutional	1024	$3 \times 3$	
	Residual			8 × 8
	Avgpool		Global	
	Connected		1000	
	Softmax			

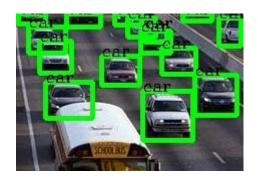
## **Model Weights**

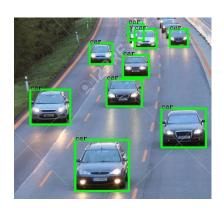
You may alternatively utilise YOLO's COCO pretrained weights by initialising the model with model = YOLOv3 (). Only if you utilise the pre-trained weights from COCO can you use YOLO for object detection with any of the 80 pretrained classes that are available with the COCO dataset. This is a good option for beginners as it requires the least amount of new code and customization.

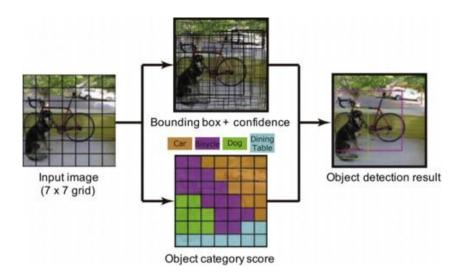
The 80 classes listed below can be found using COCO's pretrained weights:

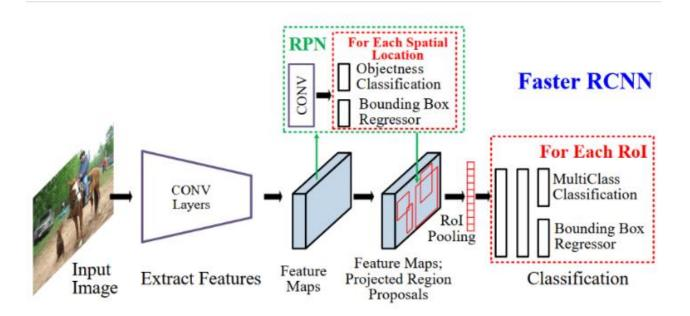
'laptop', 'mouse', 'remote', 'keyboard', 'cell phone', 'microwave', 'oven', 'toaster', 'sink', 'refrigerator', 'book', 'clock', 'vase', 'scissors', 'teddy bear', 'hair drier', 'toothbrush','person', 'bicycle', 'car', 'motorcycle', 'airplane', 'bus', 'train', 'truck', 'backpack', 'umbrella', 'handbag', 'tie', 'suitcase', 'frisbee', 'skis','snowboard', 'sports ball', 'kite', 'baseball bat', 'baseball glove', 'skateboard', 'surfboard', 'tennis racket', 'bottle', 'wine glass', 'cup', 'boat', 'traffic light', 'fire hydrant', 'stop sign', 'parking meter', 'bench', 'bird', 'cat', 'dog', 'horse', 'sheep', 'cow', 'elephant', 'bear', 'zebra', 'giraffe', 'fork', 'knife', 'spoon', 'bowl', 'banana', 'apple', 'sandwich', 'orange', 'broccoli', 'carrot', 'hot dog', 'pizza', 'donut', 'cake', 'chair', 'couch', 'potted plant', 'bed', 'dining table', 'toilet', 'tv'.











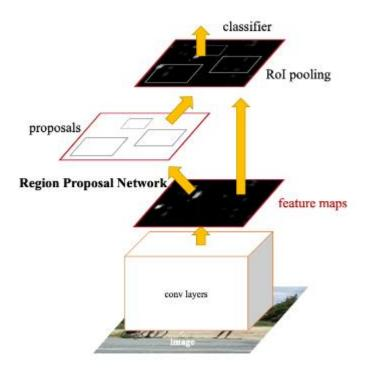


Fig: Flow Chart showing the Mechanism of the System.



With the extraordinarily rising problem starting with one side of the planet then onto the next, and it's association by conventional procedure are not strong for smooth prize reason. Consequently, there is a need to consider a reaction which can be generally perceived and would lead for the better association of object. In the current common way of thinking the sign switches at its predefined run of the mill stretch, yet the thickness of object of the street at each sign doesn't happen as previously, thus the static methodology fizzles. Under such situation, in the event that the sign happen as before to switch at its standard stretch, the side of street which is thickly populated will consistently remain totally stuffed. As alluded to in above frameworks, till date they are to getting object count just, with the objective that general review and evaluation of gathering should be possible. There are many undertakings arising to alter the persistent object direction of activity of metropolitan organizations over absolutely to and there are different drives under this, one of this is Insightful Vehicle Framework. Different drives were taken to plan a framework that can perform steady seeing of boundary i.e., the boundary exchanging time won't be predefined one, rather the exchanging time will rely on the count of object on each row or column. This course of getting the avoid of object likewise, about can be accomplished utilizing different region technique. Philosophy like object affirmation utilizing sensors could fail spectacularly at conditions when the traffic gets denser at top timings. Our point is to design and urge a little to portray the ceaseless street circumstance shut down by checking and managing the traffic issues. Thusly to happen with this experience we are utilizing a coordinated Only pull out all the stops PC based insight Model to play out the undertaking of article disclosure. Who thinks often about anything more (You onlyLook Once), is a relationship for object region. It is the one of the most essential pretrained models to give the most incredible exactness. Results be denounced is a joined understanding of RCNN and, both reason Results to be illfated a ton quicker, skilled and strong calculation. By applying object region assessment in Just hold nothing back, one can figure out what is in a picture, yet what's more where a given article is set i.e., the locale. Besides, the model is organized utilizing huge dataset hence it can perceive picture set in any irregular way i.e., it can see object whether they are turned in 360 degree. Results be censured is a strong model by seeing two enduringly arranged objects. Not at all like

conventional procedure of applying classifier on each picture and making suspicion, Just hold nothing back take a gander at the picture once what's more, however in a canny way. It separates the picture into N measures of segments and into MxM structure. Before long Only pull out all the stops applies its calculation independently in segments and anticipate conviction score/Confirmation score is the score that lets us know paying little brain to whether article is open. Considering the affirmation score, Just hold nothing back perceives an article. Only take the plunge can manage various lodgings with less execution time when separated from other pretrained models. Who thinks often about anything more registers its presumption about accuracy and efficiency

#### **Location of object:**

Numerous procedures have been created in Video Handling during the last four to five many years. One of them is matching strategy, it take the past picture and current picture and afterward make deduction between that two picture and as per the distinction it well get the level of blockage. Yet, presently we use channel strategy that can surrender exactness result to Moving object acknowledgment is in the video assessment. It will in general be used in various regions, for instance, video perception, image checking and people following. There are numerous development division methods, like methodology contrast. Frame qualification technique has less computational multifaceted nature, and it is easy to execute; its difference between the continuous edge and the reference frame is over the breaking point is considered as moving vehicle. audit, precision gauges how careful the assumptions are and survey measures how extraordinary we find all of the up-sides i.e., how specifically the articles are asked for increasing its display factor only use taking the plunge IoU, I've made my point. Affiliation is a measurement tool used to assess an article finder's accuracy on a certain dataset. IoU illustrates how two anxiously placed objects may be truly differentiated without compromising the model's accuracy.. Only pull out all the stops include two focus parts. One of the Only let it all out's part R\_CNN uses explicit chase computation and proposes definite bouncing box that positively contains protests however the other part SSD that helps with speeding up the treatment of an image. Diverged from other region suggestion course of action associations (speedy RCNN) which perform area on various region suggestions what's more, subsequently end up performing assumption on various events for various areas in an image, Just go for it designing is more like CNN (totally convolutional mind association) and passes the image size B\*B once through the CNN also, yield size is A\*A assumption. This plan is separating the data picture size as A\*A organization and for each system age 2 The class probabilities for those jumping boxes have been completed. Who is interested in other purposes? OpenCV for object area nearby distinct closer views, establishment of permission, and elimination of commotion from the data image. The recording captured by the CCTV cameras that are being utilised for observation purposes may be used to provide the data picture to the trained model. In order to acquire the picture, each side of the object will be divided into clear housings that are the same level and breadth. A Python application is called with the count obtained from the picture. Each side of the road will receive a specific amount of trade time based on the count. The program will at first check if the incorporate of vehicle in all ways and, the sign trading will happen effectively where the way with higher object count will be opened first .Another method Optical stream procedure can recognize the moving object regardless, at the point when the camera moves, but it needs extra an open door for its computational complexity, and it is incredibly sensitive to the commotion. There are various methodologies for distinguishing object on dataset like development ID, presenting lasers on the two side of the object, etc, which is somewhat long and incorporates tremendous number of image. This

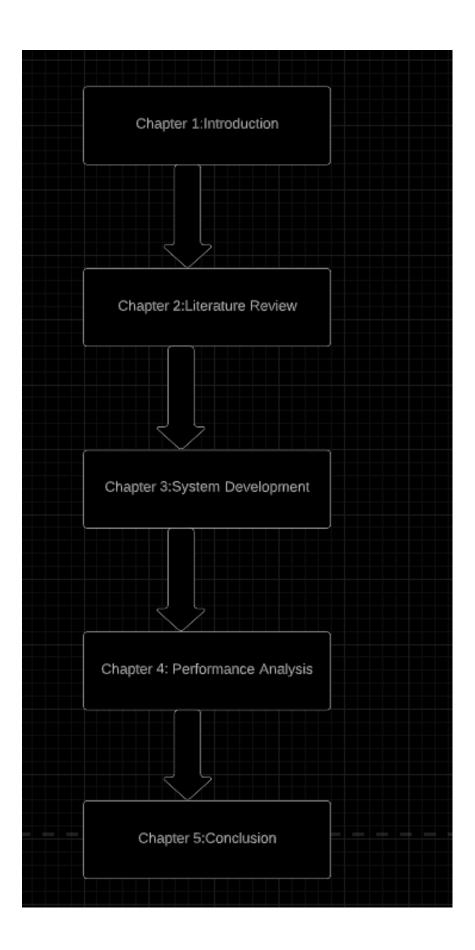
methodology uses picture taking care of techniques to count the amount of numerous object and check the thickness. The amount of object found can be used for investigating or controlling the boundray signal. Our technique relies upon two areas, image acknowledgment using video and vehicle area using picture(image) handling.

#### These two methods have Damage:

Frame qualification can't recognize the particular state of the moving object; the proposed model contrived will utilize Just go for it (you look once innovation) to recognize vehicles for higher exactness — You simply look once (Just go for it) is a front line, progressing thing ID systemYOLO, one more method for managing object revelation. Classifiers from earlier work on object recognisable proof are used to carry out disclosure. We structure object area as a backslide problem to spatially separated skipping boxes and associated class probabilities after accounting for all relevant factors. In a single evaluation, a single cerebral network predicts class probabilities and skipping boxes directly from whole images. Since the entire area pipeline is a single association, it will often be streamlined from start to finish as soon as a recognised proof is executed. The article location duty entails selecting the area on the picture where certain articles are available and gathering those articles. In the past, methods like R-CNN and its variations required a pipeline to carry out this task in several steps. Because each component needs to be placed freely, this might be delayed in running and is also difficult to smooth out. Results will be disastrous if everything is done with one mental association.

### 1.5 Organisation

Section 1 contains establishment fragments close by targets and issue announcements with the degree and utilisation of adventure. Area 2 contains the composing review of the endeavour. Segment 3 contains the need assessment for the endeavour. Section 4 contains the system plans used in the project. CHAPTER 5 contains framework followed to improve the project containing the result and assessment of extra executions of the assignment contains the discussion part about how improvement process was done presents the finish of the undertaking, its requirements and future redesigns plausible for extra headway of the endeavour. A project to research human factors issues relating to TMC control room architecture looked at two detection management. An informal chat with an operations engineer at each site and an hour-long control room observation at each facility made up the examination.



### **Chapter-2**

#### Literature review

#### Introduction

For the most part there is a hole between a speculation and sensible application, When I pick to start building this adventure I had a nice base of data anyway later on when I start to do this endeavour I found I not, SO that gives me a respectable vision to start the new undertaking that considering advancement and extraordinary capacities being created STMS, So Unfortunately there was an opening between my perception and the complete cognizance of my wanted the issue to settle.

To fill that hole I expected to make a significant chase and scrutinising computerised digital books YouTube informative activities and see a lot of advisers for prepared to start completing the Adventure.

### **Existing Undertakings**

[I] Explanation: of late, the Bound together Exhibiting Language (UML) has transformed into The most notable among showing lingos. UML is routinely used in the arrangement and execution of any structure and programming structures. UML models help to achieve valuable and non-utilitarian essentials of the structure. Also, UML gadgets have enabled the development of source code from UML diagrams to begin the programming time of building programming. In any case, due to nonattendance of clearly described semantics in UML, making source code from UML models have become testing. Subsequently remarkable UML diagrams have been used to address the handiness of the system. The basic objective of this paper is to show a Flexible object Structure using UML. Gridlock is a continuously extending issue in towns and metropolitan regions from one side of the planet to the next. Close-by experts ought to continually endeavour to grow the adequacy of their road associations and to restrict any interference achieved by incidents and events. In this paper, structure which gives a technique to controlling the traffic in freeway networks using signals that are normally obliged by locators. It works with the movement of the object signals in the entire locale to give perfect development to object through the association.

[2] Explanation: The Boundary Thickness Based Signal Organization in Busy Moment Gridlock System, which is the suggested structure, manages detection loads on either side of the object during high levels of images on the dataset at a given time. Here, we are considering the crucial situation that occurs just when fewer cars are entering the boundary and movement is beginning to move more quickly. The problem with the previous assessment is that the cars on the other side that emerged initially when stood out from others need to hang on as object is expected to build on the other side of the boundary. They have always had the same size organisation. We are putting out a solution that deals with problems of this nature by exchanging the sign and calculating the time at which the cars arrived at the stop line. We initially treated the problem with the regulation as a problem with the booking of an undertaking by processors. If the thickness is large, our system switches the sign, and the most notable time is used. We don't choose the size or length of the separation in our system. Our building exhibits results under little, moderate, and heavy object.

[3] Explanation: This advances the strategy for improvement plan between the detection affiliation and the detection control of metropolitan object, sets up the edge of the dynamic smoothing out, and takes into account the detection affiliation adventure and control undertaking of the small and medium-sized metropolitan networks in China. The entire arrangement of the special smoothing out is broken down into three stages: the primary stage, which takes into account the first object affiliation project, improves control project; the subsequent stage, which takes into account the smoothed-out traffic signal control project after the primary stage; and the third stage, which takes into account the smoothedout traffic affiliation project after the subsequent stage. The project to manage has been resolved and the best task has completed. once more. been

as an example, and it is discovered that this system is superior to earlier ones following an evaluation based on automated experience.

Detection time is huge information for object the load up structure, which can help people with organising their agenda and further foster their work efficiency. The improvement of splendid detection time information structure for various moving object ID and following on algo made from an embedded Linux stage and a picture sensor. A negligible cost system with high resources is supposed to get a image of the really taking a look at locale, inspect it and play out the object revelation and following course of the image to check the speed and time taken of moving vehicle beginning with point then onto the following point on the scene. Accordingly, this will review some of embedded board that been used with picture taking care of to sort out which kind of stage that is proper also, possible to measure and evaluate the development time. This adventure bases on a firmware-based books trategy for vehicle disclosure. This approach distinguishes the vehicles in the source picture, and applies an ongoing identifier for all of the vehicles. Later it arranges every vehicle on its vehicletype assembling and counts them all by independently. The the made approach was done in a firmware stage which results in better accuracy, high steadfastness and less slip-ups. A metropolitan traffic signal system, which is an arrangement considering the consistent traffic stream information and the arrangement has gotten together with traffic signal speculation, use of single chip PC and ultrasonic advancement, plan and assessment of the traffic light structure considering traffic. Differentiated and the regular control structure, the system has the going with credits: the range time of traffic sign can be insightfully set by the amount of road vehicles; a need of way can be consigned by the real interest when a vehicle is around night time, thus on.

We can take the catch picture from live camera that can take every 10 sec a catch picture. Picture Upgrade is the technique associated with changing high level pictures so the re-sults are more suitable to look good or further assessment. For example, we can eliminate clatter, which will simplify it to recognize the article. Picture improvement are same used in picture recognizing and video recognizing ex-cept in picture rode process are not use. Beginning step is dispensing with little related parts and things from twofold picture by using capacity demonstrated for this cycle. Those articles have less pix-els than as far as possible Model: if we put the edge is same to 10 PIXEL, the thing has size under 10 will dispense with. Wiping out the upheaval in the picture is one of the most critical and by and large inconvenient of the pre-dealing with tech-niques; yet after that it will simplify the work. Second step is by make extend process it will expand/smooth the white locales and fill in dim districts near borders/edges. Broaden process take two parame-ters first the image in stage before it and the other is described by another capacity by makes a level getting sorted out part with the foreordained neighbourhood it has 2 father rameters first for portray the sort of shape need to draw it and other is a size of grid containing 1's and 0's; the region of the 1's portrays the neighbourhood for the morphological movement. The centre (or starting) of organisation is its center part. Third step is by make rode process it will intensify the dim locales and consume the white areas, detection following incorporates perpetually perceiving

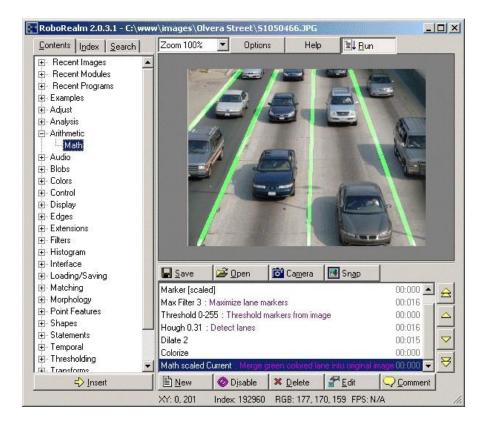
the distinguished object in video progression what's more, is done by expressly meaning the breaking point around the de-tected object.

following is a troublesome issue. Difficulties in following object can arise due to unexpected object development, changing appearance instances of the object, object-to-object. In my paper we use in like manner from Very front Finder mass capability ability. This capacity recognizes the object and a short time later from hopping box we get the size of the distinguished object. After that we draw a square shape around the recognized object

#### Similar Project applications in Real Life

Roborealm is a PC vision application that permits you to deal with pictures from webcams and IP cameras. You can automatically control the application and interaction pictures from the camera.

Roborealm is accessible for Windows and Macintosh.



ROBOREALM is an exceptionally versatile application. It can run on a solitary machine or be disseminated across different machines. The application is intended to run on a group of machines for further developed execution and overt repetitiveness. it benifits from a vigorous focal handling unit (computer chip) and a lot of memory to present the many cycles expected by the application. The computer chip is answerable for the handling of all approaching and active information, and the memory stores every one of the information and data expected by the application to work. The application involves similar essential equipment parts as a web server, yet with some extra specific equipment.

Roborealm permits you to complete 2 things that no other robot programming does:

1) It permits you to utilize vision to control your robot. This is typically the occupation of the central processor yet Roborealm empowers you to utilize the computer chip to control different gadgets than simply the vision handling. This diminishes the computer processor above the vision handling and takes into account better mechanical control. It likewise takes into consideration a few intriguing activities, for example, face following.

2) Roborealm can be utilized to connect with other programming (for example Microsoft Succeed). This takes into consideration many conceivable mechanical applications.

#### How that design work:

One of the most key endeavours in #machine vision is to divide from the foundation to run express tests against just those regions of the picture that are of interest. Standing apart a model thing from something recognized is a persuading method for picking whether something specific changes with a known norm. The Surface module is utilised to feature surface abnormalities that depict surface. Like edge ID.

Instead of using inefficient and traditional region based convolutional neural networks(R-CNN), with producing candidate bounding boxes with CPU and passing CNN one by one ,we choose Faster R-CNN , a method approaching real time rates, ignoring the time spent on region proposals and thus realizing the speed improvement . I have test this method on imageNet dataset . In this project mainly working on faster R-CNN for object detection and recognition and object detection is a challenge in computer vision

## **Chapter-3**

## **System Development**

#### 3.1 Introduction

Because we are looking for a flexible solution to better this activity, a coordinated approach will be the best way to go. There is no one size-fits-all solution to this inquiry, as the plan of a object the executives framework will fluctuate contingent upon the particular requirements of the area in which it is being carried out. In any case, a few components that ought to be viewed as in any rush hour the board framework configuration include:

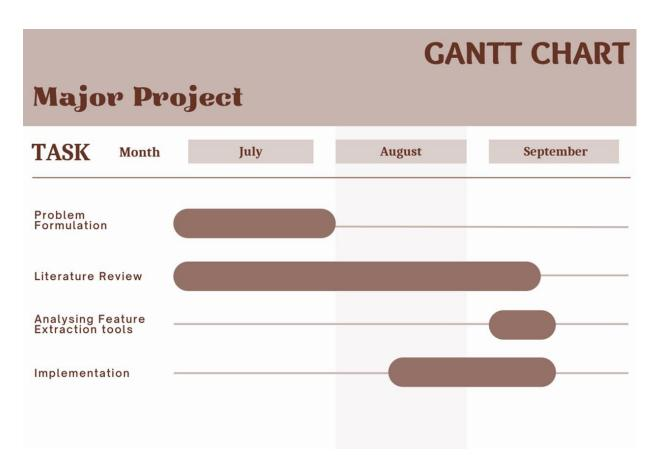
- The current and projected boundary for the area being referred to.
- The particular object examples and clog focuses inside the area.
- The sorts of object that will utilise the framework
- The framework that is now set up
- The spending plan that is accessible for the task.
- The framework ought to have the option to screen
- The framework ought to have the option to distinguish and answer.
- The framework ought to have the option to improve object stream by changing sign timing.
- The framework ought to have the option to connect with other object the board frameworks.
- The framework ought to have the option to give ongoing data to clients.

## Advantages of faster R-CNN

Faster R-CNN is a single-stage model that is trained end-to-end. It uses a novel region proposal network (RPN) for generating region proposals, which save time compared to traditional algorithms like Selective Search. It uses the ROI Pooling layer to extract a fixed-length feature vector from each region proposal.

### 3.3 Project Schedule and Gantt Chart

A Gantt chart is one of the most popular and useful tools for showing activities (tasks or events) displayed against time and is frequently used in project management. On the left side of the chart is a list of the activities, and at the top is a suitable time scale. Each action is represented as a bar, with the beginning, middle, and end dates of the activity corresponding to the location and length of the bar.



Phase 1

#### Phase 2 Gantt Chart

An undertaking of the board instrument known as a Gantt graph shows the connection between work that has been finished over the long haul and the time that was initially booked for it. The start and finishing dates of undertakings, achievements, connections between errands, chosen ones, and more can be in every way found in a Gantt graph.

Diagrams were made by Henry Gantt in the mid twentieth 100 years to follow how labourers were doing on an errand. It simplified it for chiefs to decide if creation plans were on track, early, or late. Huge scope development projects like the Hoover Dam and the highway framework were dealt with the utilisation of Gantt graphs, which changed project the executives. Gantt outlines were first made on paper, however as PCs developed more predominant during the 1980s, they got more perplexing between work that has been finished over the long haul and the time that was initially booked for it. The start and finishing dates of undertakings, achievements, connections between errands, chosen ones, and more can be in every way found in a Gantt graph.

### Requirements

\$ pip install -r requirements.txt

```
In [1] import cv2 from matplicitib import pyplot as plt import numpy as np import os import numpy as np import os import pandas as pd import random from skimage import topyfile import sys import time from this port copyfile import sys import time import sys impo
```

- 1) Introducing the systems for the improvement of the model like keras, tensorflow, openCV, Just go for it.
- 2) Characterising the dataset
- 3) Advancing the dataset to work with Just go for it system
- 4) The course of transformation of the dataset to help Consequences be damned.

Preparing the dataset with Just go for it structure:

- 1) Arranging the preparation model
- 2) Preparing the model in the wake of characterising every one of the various classes in the dataset.
- 3) Making loads for the model

Conveying Consequences be damned System:

- 1) Non max concealment
- 2) Identifying the object
- 3) Including the quantity of articles in the dataset.

#### **Technological Details**

The proposed framework contains three fundamental stages. It begins with the responsibilities of the video managed from a camera unit. Managing the data sources in addition comes in this stage. In the going with stage, the course of article region happens on the data sources. In this stage, the information depicting the continuous traffic will show up.

In the last stage, prior information will be utilised to work out the right timekeepers for every way. In this basic section of the traffic light framework, the data sources will be perceived in isolated four individual records of each and every way in the centre. These records could come in any goal or combination plan. The chief errand in this piece of the arrangement will be to restore the goal of the information records to make every one of the four data sources uniform furthermore, steady for the area model. The records are changed according to an explicit target of 240 by 480 pixels each and the variety of blueprints of the video will be changed in the RGB (Red, Green, Blue) grouping plan. Any records which could get sent in other collection plans like CMYK or HSV (Shade, Submersion, Worth) will be traded over absolutely to RGB in a 3-layered bundle structure, containing 3, 2-layered organizations of each tone part respect in the video outlines. At long last, these records will be chopped down to a couple picked outlines considering a certain range

The going with season of the proposed blueprint is to apply object affirmation to the got outlines from the past stage. Here the lodgings will be passed to the article ID model of the client's decision in a multi-hung climate to get the separating bits of evidence of all simultaneously appropriately recognizable vehicles in every scene. The execution of

YOLOv5 is accomplished in the PyTorch man-made knowledge structure which is worked over the Python programming language. In this proposed strategy, among the five specific sizes of models, the tremendous affiliation i.e., "yolo 5L" was utilised as it fit the necessities considering the scope of articles which were being distinguished. At the point when the region stage is finished, there will be a great deal of comes to fruition considering perceiving every way containing the classes of vehicles, count, areas of disclosure in the edge (skipping boxes). These outcomes will determine each specific reach to get new updates of every method for wrapping up the going with clock values, which come in the accompanying season of the blueprint. You essentially look once (Only pull out all the stops) is an extreme forefront, steady thing region system YOLO, another strategy for overseeing object exposure. Previous work on object ID does confirmation using classifiers. We define object region as a lose the trust problem to spatially disengaged weaving boxes and related class probabilities after taking everything into account. In a single evaluation, a specific psychological network predicts class probabilities and skipping boxes directly from entire visuals. Considering the full transparency

Since the pipeline is a single organization, it will always be preferable to begin than to terminate when an affirmation is executed.

The article's unmistakable confirmation task consists in picking the locale on the picture where certain things are available, as well as sorting out those things. Previous theories used a pipeline to carry out this task in various stages, much as R-CNN and its variations. Due to the need for open organization of each component, this might be time-consuming to operate and difficult to revamp .Only put it all on the line, does everything with a solitary brain affiliation. To beat the flaws of static watches, it changes into a fundamental way to override them with Dynamic tickers by thinking about what's going on with gridlock issues in metropolitan organizations. Exploiting detection information from cameras coordinated at the convergence point, our calculation spins around moving the clock by giving Ideal Stream furthermore, Least holding up time at the convergence point. All along, the calculation sorts out the limit with respect to the persistent traffic situation, so it tends to be utilised for picking the class every single way. The end is picked utilising the mean of the tremendous number of densities. The estimation of the mean depends upon the densities from ways where the boundary. The classes are allocated into three groupings in explicit Low, Medium and High.

# Chapter-4

# Performance Analysis

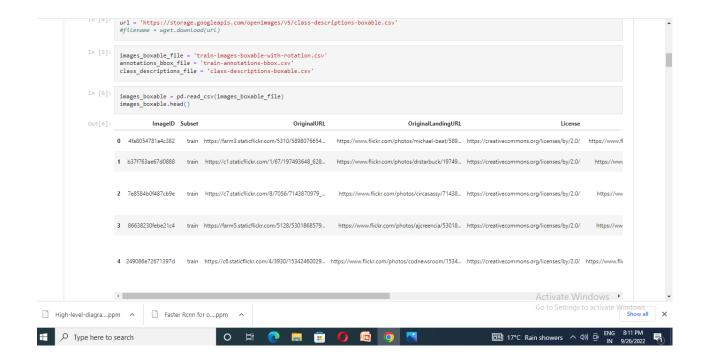
## 4.1 Proposed Model

Our suggested framework uses picture processing and item positioning to extract a picture from the CCTV cameras at junctions as a contribution for real-time boundary thickness computation. This framework can be stalled into 3 modules: image Recognition module, Signal Exchanging Calculation, and Recreation module. As displayed in the figure underneath, this picture is given to the object identification calculation, which utilises Just go for it. The quantity of object of each class, like table, bicycle, To determine the thickness of object, This thickness, along with a few other factors, is used in the sign exchange computation to determine the clock for each boundary..

## Detection of object module

The suggested structure makes use of Just go for it (you only need to look once) to find the vehicle's location, which provides the best accuracy and response time. For vehicle discovery, a unique Consequences be damned model was created that can distinguish between object of several types, including carts, bicycles, weight vehicles ,By physically annotating images from Google with Label IMG, a tool for graphical picture explanation, the dataset for the model's preparation was available.

• Then, using the pre-made loads acquired from the Consequences be damned website, the model was constructed. According to the specifications of our model, the.cfg file's design that was used for preparation was modified. By developing the "classes" variable, the number of result neurons in the top layer was made to be equal to the number of classes the model should be able to recognise. This was a five-object, bicycle, table, classroom, and cart scenario in our framework. A similar adjustment to the number of channels should be made using the formula 5\*(5+class count), which in our instance is 50.



- The model was prepared till the misfortune was practically reduced after making these setup adjustments, and as of right now, it doesn't seem to be becoming any worse. This signalled the completion of the planning, and our requirements were now refreshing the loads.
- Using the OpenCV library, these loads were then imported into the code and used to locate the car. The base level of certainty anticipated for successful location is given as an edge. The result is provided in a JSON format, i.e., as key-esteem matches, in which markings are keys and their certainty and directions are values, after the model has been stacked and a picture has been taken care of for the model. Once more, the leaping boxes on the images may be drawn using OpenCV

Switching of Signal

The object location module's return on boundary thickness is used by the sign exchange calculation to set the green sign clock. Additionally, it alternates between the signals on a regular basis according to the time. Data about the cars that were identified from the location are used in the computation module, as explained in the previous section, is information. The mark of the article is designated as the key in the JSON design, and the certainties and directions are the features. The total number of object in each class is then calculated using this information once it has been processed.

After this, the boundary sign time for the sign is determined and doled out to it, and the other object seasons of different signs are changed likewise. The calculation can be increased or down to quite a few signs at a crossing point.

The following variables were taken into account when doing the calculation:

 When the photograph should be acquired depends on the handling season of the computation to determine boundary thickness.

- Total number of object in each class, including cars, table, cruisers, and so on.
- Using the aforementioned variables, boundary thickness was calculated.
- Time is increased due to the slack that each object experiences upon ignition, as well as the non-straight increase in slack experienced by the object at the rear.
- The average object detection when on, for instance, the average time anticipated for each class of object to cross the sign.
- The primary and strictest time restriction for the boundary term is to prevent famine.

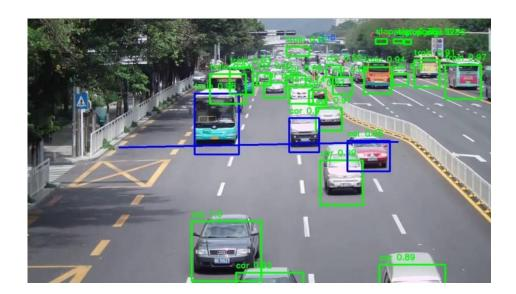
#### **Algorithm Working:**

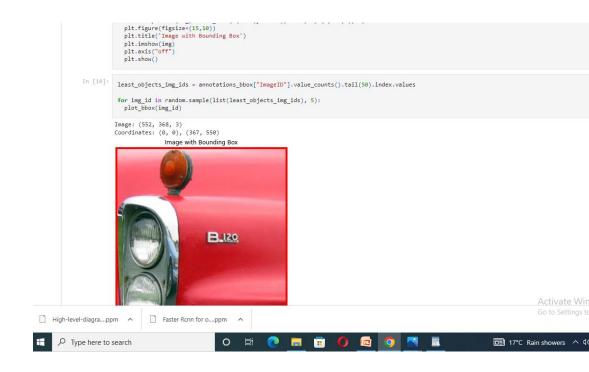
Which algorithm do you use for object detection tasks? I have tried out quite a few of them in my quest to build the most precise model in the least amount of time. And this journey, spanning multiple hackathons and real-world datasets, has usually always led me to the R-CNN family of algorithms.

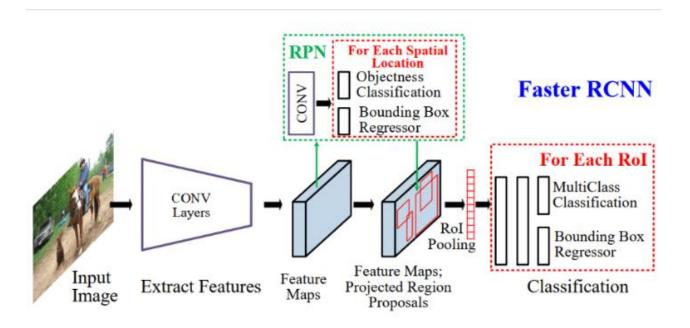
It has been an incredible useful framework for me, and that's why I decided to pen down my learnings in the form of a series of articles. The aim behind this series is to showcase how useful the different types of R-CNN algorithms are. The first part received an overwhelmingly positive response from our community, and I'm thrilled to present part two

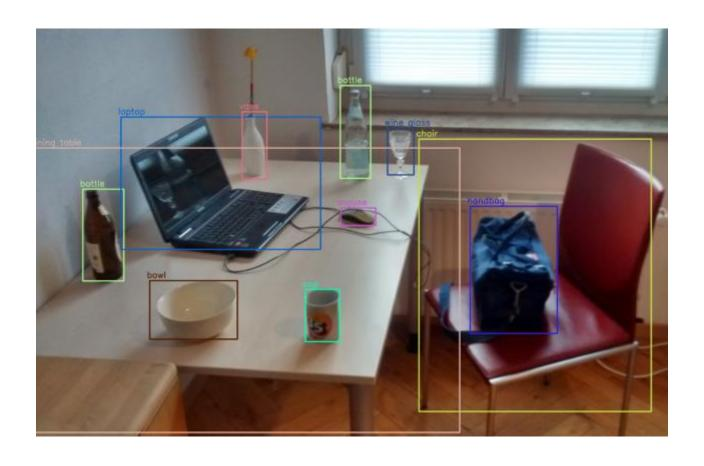
To give detector supervisors more prominent control, the locale, i.e., the region, the boundary, the domain, or even the intersection point, can decide how long it commonly requires for each sort of object to go through an intersection. For this, data from the different dataset experts may be checked out.

Rather than going from the most thick heading first, the signs substitute in a repetitive example. This is as per the ongoing construction, where the signs are consistently in a foreordained example without expecting individuals to change their functioning techniques or create any upheaval. Furthermore comparable to the ongoing structure is the sign solicitation, and the boundary signs have additionally been addressed.









```
TsvHttpData-1.0
https://c2.staticflickr.com/6/5596/14683982388 b0e87982c1 o.jpg
     152037
               RA3IbHF18Hnm2iqh7IWHtA==
https://c8.staticflickr.com/5/4012/4493750610 d26c8bec84 o.jpg
     6354842 yqPpQ/E2SIog1F5ZP5Xiug==
https://farm8.staticflickr.com/6011/5947607462 7b52e7fcd1 o.jpg
     10344048 niMmEaLw2Bd7E4lpJf57EQ==
https://farm5.staticflickr.com/3861/14630417503 f97e72581c o.jpg
              pU+KEf4gptMVNhzrgaCtZA==
     587722
https://farm6.staticflickr.com/3745/13557568233 990ed127fd o.jpg
     192267
              eQjHZUrpbmJgKe7Le1+WGg==
https://farm1.staticflickr.com/3860/15132542388_26849326ce_o.jpg
     2015532 c1xsjZ6/YxISn8Dz5aPp/Q==
https://c1.staticflickr.com/9/8049/8396063099 f73d6b17d3 o.jpg
     2362396 ZIHhjo9UQWQAuluhu2Es+w==
https://c6.staticflickr.com/4/3836/14771937725 0276b36766 o.jpg
     3276841
               7eAdPP/yar0Q/r0PbXk+bA==
https://farm8.staticflickr.com/3682/9905850664_c301de1fa0_o.jpg
     85777 Nl103xXpE69dOrOIiHd8Fw==
https://farm2.staticflickr.com/2280/2136296371 112ca1b11a o.jpg
     1498100
              l1kAfzp9gqYaSxHSZhL9PA==
https://farm4.staticflickr.com/7524/15682074742 b16e9b9995 o.jpg
     1298021 d9RUomlBZWOf5BVxne1Xiw==
https://farm2.staticflickr.com/1327/3267657138 56bce9913c o.jpg
     39666U+ZKGslcT7LyUBn11itJZw==
https://farm2.staticflickr.com/3083/5761428654 e18fd334c9 o.jpg
               IHSiuCCkW8VpgS1R7aO3BQ==
     429738
https://c5.staticflickr.com/8/7178/6861331258 b15909928a o.jpg
     44755 2kVQUjfOr+rp8ao4DruGRQ==
https://farm4.staticflickr.com/7003/6663455397 113dd71433 o.jpg
```

#### **Dataset Used**

While certain datasets are currently accessible to help simulated intelligence models, they normally center around impeccably organized driving circumstances. This frequently has to do with a very clear cut structure, like pathways, barely any unmistakable classes for object members, an absence of variety in the vibe of things or establishments, and severe compliance to detection guidelines. We pick the Imagenet Dataset as our principal hotspot for fostering the pictures for our work. IDD is a novel dataset for deciphering road scenes in unstructured circumstances, when the previously mentioned hypothese are ordinarily false. It contains 10,000 pictures that have been painstakingly made sense of utilizing 80 classes and 180 driving progressions on numerous image. Rather than notable benchmarks like Cityscapes, the imprint set is extended to demonstrate extra classes.

Our dataset explanations include distinctive markers like the men, the auto-cart, the monster, and so on. also focus on identifying realistic image areas next to the boundary. The dataset's markers are organised into a 4-level order. Each of these levels is identified by a unique numeric identity. A dataset is a gathering of information that has been coordinated here and there. Any sort of information, including series, exhibits, and data set tables, can be found in a dataset.

# Chapter-5

#### Conclusion

#### **Conclusion**

The goal of this effort is to advance smart object detection frameworks by nurturing a Selfversatile calculation to regulate object detection in deep Learning. This new structure aids in the development of object at any locations, resulting in decreasing obstruction, lowering emissions, and so on. The video's extravagance for better results. The importance of information in detecting the cutting edge in object finding, classification, and following for continual applications is highlighted by its characteristics. Simply said, it provides very swift deduction speed with a minor split in exactness, especially at lower objectives and with more modest pieces. While continuous derivation is possible, applications that employ edge gadgets require changes to either the engineering plan or the edge gadget's equipment. At long last, we have offered another computation taking this constant information from Just go for it and progressing phases to reduce object holding up time. This undertaking is very beneficial for an alternate part of utilizations, as referenced\before you may include it in any sector for instance security folks or for enhance the business knowledge of the consumers. Furthermore, this project is designed in such a way that you will be able to redo it for personal use, such as a home computerization framework... and so on. For the future, I plan to make this project open source programming to allow others to contribute to it and make it better. Below, you can find the project's strengths and weaknesses. The proposed calculation was fruitful in distinguishing the sort of object detection refusal infringement determined in this examination. Because of the shifted edge prerequisite for the predetermined object offense, the discovery intermingling is unique. The innovation can distinguish breaks. The framework can handle each informational collection in turn, furthermore. Moreover, the application runtime may be made somewhat quicker by utilizing a machine with a quick computer chip or GPU.

As my connection with my workplace has helped me a lot to aid my task such as CNN,YOLO etc., it is also my point of solidarity in the project. However, one significant problem was that I lacked excellent information about .As a cycle and contrast, venture the board. However, up to this moment, I had gained substantial experience and talents that will help me progress in my life and job. This new structure aids in the development of object locations, resulting in decreasing obstruction, lowering emissions, and so on. The video's extravagance for better results. The importance of information in finding the cutting edge in object finding, classification, and following for continual applications is highlighted by its characteristics. Simply said, it provides very swift deduction speed with a minor split in exactness, especially at lower objectives and with

more modest pieces. While continuous derivation is possible, applications that employ edge gadgets require changes to either the engineering plan or the edge gadget's equipment.

#### Goals achieved

Based on my previous experience, I have had success in achieving the objectives listed below while working on the project.

Some parts didn't succeed because of a poor evaluation of the issue, but it's anything but a fundamental or plug focus that can prevent progress in the activity.

Furthermore, I will donate time later on to make the product a true thing and want to achieve more accuracy. Used for Advanced GUI for better visualisation can be used for providing an hardware model at a small scale

## **Future Scope:**

This project still needs a lot of work and can be enhanced. boosted by including object information in a public mobile application The system may also be customised. more efficient by employing a higher resolution camera or by industrial ultrasonic sensors in place of the IR sensors grade sensors that do the same function Additional modifications. Modifications can be made to the system to allow for emergency In every case, object should be given first attention. Future job directions might include widening the recommended calculation for global object executives, keeping in mind the progression of the relative variety of numerous object.

## References

- [1] Tao Kong, Anbang Yao, Yurong Chen and Fuchun Sun, "HyperNet: Towards accurate region proposal generation and joint object detection", Proceedings of the IEEE International Conference on Computer Vision and Pattern Recognition (CVPR), 2016
- [2] Smart detection Management System using internet of things," IEEE Xplore. [Online]
- [3] Dinkar Sitaram, Nirupama Padmanabha, Supriya S, Shibani S, "Still Image Processing Techniques for Intelligent Traffic Monitoring", 2015 Third International Conference on Image Information Processing
- [4] X. Wang, L.-M. Meng, B. Zhang, J. Lu and K.-L.Du, "A Video-based object Violation Detection System," in MEC, Shenyang, China, 2013
- [5] R. B. Girshick, Fast R-CNN. In ICCV, pp. 1440-1448, 2015.
- [6] Dai, Y. Li, K. He et al., R-FCN: Object Detection via Region-based Fully Convolutional Networks, 2016.
- [7] Joseph Redmon and Ali Farhadi, "YOLOv3: An Incremental Improvement"

# **Appendix**

Python— It is a generally helpful programming language made in the late 1980s, what's more, named after Monty Python, that is used by enormous number of people to get things done from testing focal processor at Intel, to controlling Instagram, to building PC games with the PyGame library, furthermore filling picture taking care of such in our endeavour

Open CV: An open source PC vision and AI programming library is called OpenCV (Open Source PC Vision Library). OpenCV was created to provide a standard basis for computer vision applications and to hasten the use of machine learning in commercial products. Since OpenCV is a BSD-approved product, businesses can easily use and modify the code.

Neural Network Organization — A brain network is a set of calculations that mimics the way the human brain works by attempting to identify significant connections among a large amount of data. Brain networks imply natural or artificial neuronal networks in this way.

Mind affiliations might adjust to new information, so they produce the best outcomes without endeavouring to change the basic standards of result. The potential for mind associations, which has its major roots in fake comprehension, is rapidly becoming well known in the advancement of exchanging frameworks.

CNN — Inside Profound Learning, a Convolutional brain organisation or CNN is a kind of association, which is for the most part used for picture/object affirmation and gathering. Profound advancing thusly sees objects in an image by using a CNN. CNNs are expecting a huge part in various endeavours/capacities like picture dealing with issues, PC vision tasks like repression and division, video assessment, to see checks in self-driving vehicles, as well as talk affirmation in ordinary language dealing with. As CNNs are expecting a tremendous part in these rapidly creating and emerging districts, they are very notable in Profound Deep Learning.

YOLO — In a solitary evaluation, a solitary brain network precisely predicts class probabilities and skipping boxes from whole visuals. Since the whole region pipeline is a solitary affiliation, execution of the perceived evidence will frequently streamline it from starting to end.